### GIS Community of Practice Monthly Forum Last Wednesday of the month

Wednesday, January 31<sup>st</sup>, 2024 1:30 – 2:30 PM





## Welcome to the GIS CoP Forum!



'A map says to you. Read me carefully, follow me closely, doubt me not ..... I am the earth in the palm of your hands' ~ Beryl Markham, Aviator (1902-1986)

# GIS Community of Practice (CoP)

- Welcome to the GIS CoP forum.
- For the best experience, please use your computer to join the meeting.
- Mute your audio.
- Turn off your video unless you're presenting or in active discussion.
- Use the raise hand button or the meeting chat for comments and questions.
- We will begin shortly.

## GIS CoP Agenda

Welcome

o Lothar Petrik, CDT Data Engineering Architect

Main Topics

- Beginning of the Year Check-In Survey Results
- Napa County; Local Government Use of State Hexagon Imagery, Matt Lamborn, <u>matt.lamborn@countyofnapa.org</u>
- Caltrans; GPS Control Networks, Kevin Maxwell, <u>kevin.maxwell@dot.ca.gov</u>
  - o Contact Caltrans if your government entity has a potential GNSS control site location.
  - o Future Trends Report THIRD EDITION
- $\circ~$  Outage, Recovery and Lessons Learned– CDT

Conferences/ Events

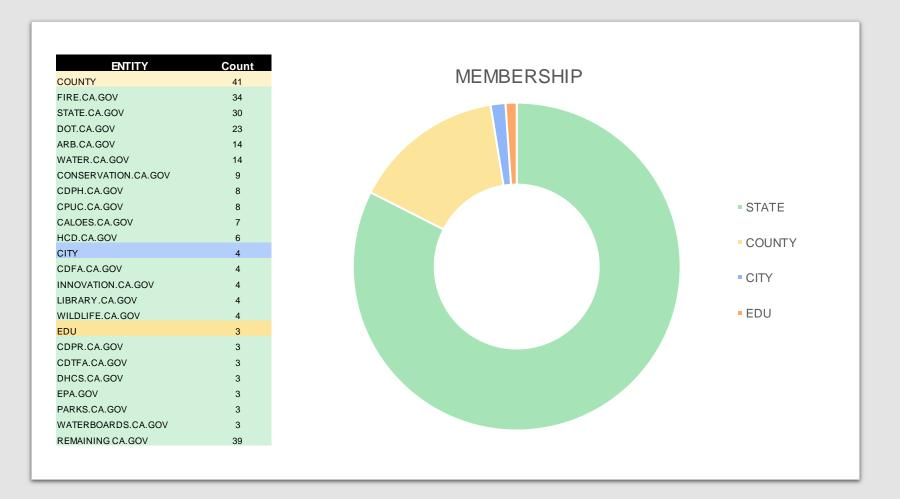
- CalGIS March 18-20, 2024 Visalia, California
- o ESRI User Conference July 15-19, 2024 San Diego, California

Who are the members of the CoP?


# Start of 2024 Member Survey

GIS Community of Practice January 2024 What technologies and challenges are we facing?

# CoP Membership – We are growing!



# Survey Topics





Implementing

More Investigation Needed



Changes to Open Data



Suggestions for the CoP

# Phasing Out

#### ArcMap

Web App Builder

AutoCAD

Management that still thinks Excel is a database

# Implementing

Enterprise 11

Experience Builder

ArcPro to replace some former CAD usage

Workflow Manager

Velocity

## More Investigation Needed

Tracking User Content in AGOL

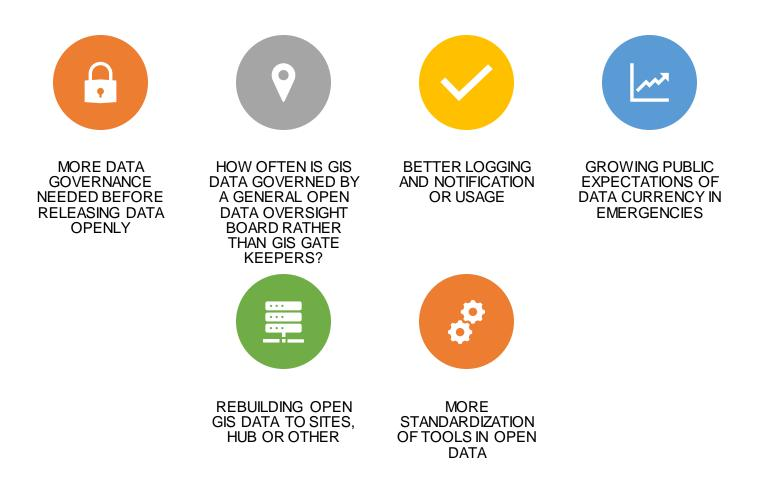
Responsible Use of AI for Web App Dev & Coding

**3D** Viewers, BIM integration

**ESRI Street Map Premium** 

ArcGIS Mission

#### **Open** Data



#### Suggestions



List no or low cost GIS training options in this difficult budget year



Snowflake & how it integrates with ESRI GIS



More examples of how data is shared between governments



GIS automation examples



## Next GIS CoP Monthly Forum

## Wednesday, February 28th , 2024

Questions or comments send to: gio@state.ca.gov



